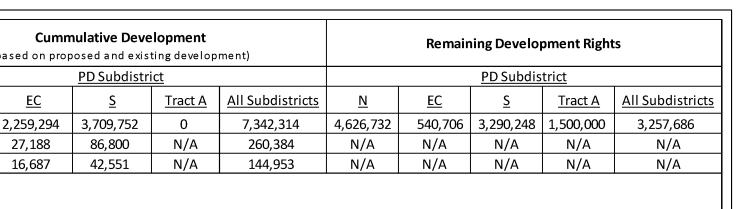
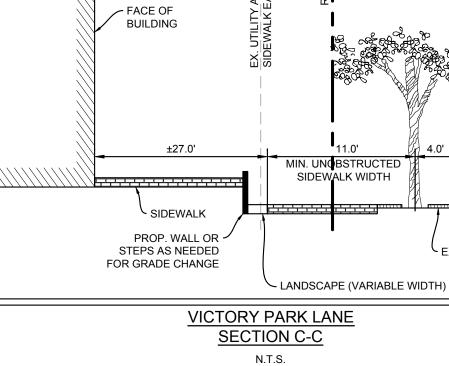
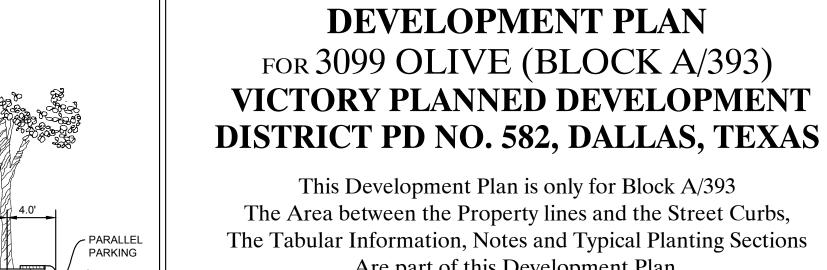


| | Proposed Development (based on this development plan) <u>PD Subdistrict</u> | | | | | Existing Development (based on ACC and all other development plans approved) <u>PD Subdistrict</u> | | | | | (bas | |
|----------------------------|---|-----------|----------|---------|------------------|--|-----------|-----------|----------------|------------------|-----------|---|
| | | | | | | | | | | | | |
| | <u>N</u> | <u>EC</u> | <u>S</u> | Tract A | All Subdistricts | <u>N</u> | EC | <u>S</u> | <u>Tract A</u> | All Subdistricts | <u>N</u> | |
| FLOOR AREA (SF) | 0 | 0 | 445,145 | 0 | 445,145 | 1,373,268 | 2,259,294 | 3,264,607 | 0 | 6,897,169 | 1,373,268 | 2 |
| PEDESTRIAN OPEN SPACE (SF) | 0 | 0 | * | N/A | 0 | 146,396 | 27,188 | 86,800 | N/A | 260,384 | 146,396 | |
| LANDSCAPE AREA (SF) | 0 | 0 | * | N/A | 0 | 85,715 | 16,687 | 42,551 | N/A | 144,953 | 85,715 | |







^CEX. TREE GRATE

The Tabular Information, Notes and Typical Planting Sections Are part of this Development Plan. All other graphic illustrations are for Information Only And are not part of the Development Plan

DATE ISSUED: FEBRUARY 20, 2018 CASE NUMBER: M178-013